

ARTICLE

Received 31 Mar 2015 | Accepted 28 Aug 2015 | Published 9 Oct 2015

DOI: 10.1038/ncomms9511

OPEN

Loess Plateau storage of Northeastern Tibetan Plateau-derived Yellow River sediment

Junsheng Nie¹, Thomas Stevens², Martin Rittner³, Daniel Stockli⁴, Eduardo Garzanti⁵, Mara Limonta⁵, Anna Bird⁶, Sergio Andò⁵, Pieter Vermeesch³, Joel Saylor⁷, Huayu Lu⁸, Daniel Breecker⁴, Xiaofei Hu¹, Shanpin Liu¹, Alberto Resentini⁵, Giovanni Vezzoli⁵, Wenbin Peng¹, Andrew Carter⁹, Shunchuan Ji¹ & Baotian Pan¹

Marine accumulations of terrigenous sediment are widely assumed to accurately record climatic- and tectonic-controlled mountain denudation and play an important role in understanding late Cenozoic mountain uplift and global cooling. Underpinning this is the assumption that the majority of sediment eroded from hinterland orogenic belts is transported to and ultimately stored in marine basins with little lag between erosion and deposition. Here we use a detailed and multi-technique sedimentary provenance dataset from the Yellow River to show that substantial amounts of sediment eroded from Northeast Tibet and carried by the river's upper reach are stored in the Chinese Loess Plateau and the western Mu Us desert. This finding revises our understanding of the origin of the Chinese Loess Plateau and provides a potential solution for mismatches between late Cenozoic terrestrial sedimentation and marine geochemistry records, as well as between global CO₂ and erosion records.

NATURE COMMUNICATIONS | 6:8511 | DOI: 10.1038/ncomms9511 | www.nature.com/naturecommunications

¹ Key Laboratory of Western China's Environmental Systems (Ministry of Education), College of Earth and Environmental Sciences, Lanzhou University, Lanzhou 73000, China. ² Department of Earth Sciences, Uppsala University, Villavägen 16, 75236 Uppsala, Sweden. ³ Department of Earth Sciences, University College London, Gower Street, London WC1E 6BT, UK. ⁴ Department of Geological sciences, University of Texas, Austin 78712, USA. ⁵ Department of Earth and Environmental Sciences, University of Milano-Bicocca, Piazza della Scienza 4, 20126 Milano, Italy. ⁶ Department of Geography, Environment and Earth Sciences, University of Hull, Cottingham Road, Hull HU6 7RX, UK. ⁷ Department of Earth and Atmospheric sciences, University of Houston, Houston, Texas 77204, USA. ⁸ School of Oceanographic and Geographic Sciences, Nanjing University, Nanjing 210023, China. ⁹ Department of Earth and Planetary Sciences, Birkbeck, University of London, Malet Street, London WC1E 7HX, UK. Correspondence and requests for materials should be addressed to J.N. (email: jnie@lzu.edu.cn).

he Yellow River (Fig. 1) currently has the world's highest sediment load¹, with an annual sediment discharge of $1,080 \times 10^6$ ton per year to the ocean. It is therefore a critical link between eroding uplands and terrigenous sediment records of the marine sedimentary basins used extensively to reconstruct orogenic denudation histories²⁻⁴. The river's sediment sources, transport and dispersal patterns, as well as its formation history⁵⁻⁸, are key for understanding the controversial timing, cause, extent and impact of uplift and denudation of the Northeast (NE) Tibetan Plateau and tectonic-climate linkages^{3,9,10}. However, the origin and drainage history of the river are highly controversial, with estimates of establishment of the current drainage patterns ranging from the Eocene to late Pleistocene^{6,8,11}. Furthermore, the globally important climate and dust archive, the Chinese Loess Plateau loess deposits that lie within the square bend of the Yellow River (Fig. 1), are widely considered to be derived solely from aeolian transport of dust directly from source regions in NE Tibet, western China or northern China and Mongolia^{12–20}. The Yellow River is considered to be a net remover of sediment from the Loess Plateau²¹⁻²³. However, a recent study²⁴ suggests that the Yellow River has provided sediment to the Loess Plateau during the last glacial period, casting doubt on the origins of this climate and atmospheric dust archive. Key to unravelling these questions is constraining the river's past and present sediment sources and dispersal patterns.

Here we constrain these sources and dispersal patterns using the first extensive modern and paleo-river sediment provenance data set based on combined detrital zircon U–Pb dating, heavy mineral and framework petrography. The results show that the Loess Plateau is a major terrestrial sink for Yellow River sediment eroded from the NE Tibetan Plateau.

Results

Modern Yellow River provenance data. Sediment samples from bars in the upper (Fig. 1; samples 1-11; refer to Supplementary Table 1 for sample information) and lower reaches (samples 18-22) of the modern Yellow River show similar provenance signals (zircon U-Pb data (Supplementary Data sets 1, 2 and 3), heavy mineral (Supplementary Table 2) and bulk petrography (Supplementary Table 3)) and are also similar to the modern western Mu Us desert (sample 25) and the Quaternary Chinese Loess Plateau samples (Fig. 2; Supplementary Figs 1, 2 and 3). In contrast, modern bar sediment samples from the Yellow River middle reach (Fig. 1; samples 12-17) show different signals, similar to the Cretaceous sandstones overlying the North China Craton^{24,25} and similar to the modern sands of the eastern Mu Us desert (samples 26 and 27; Fig. 2; Supplementary Figs 1 and 2). The zircon U-Pb ages of the upper and lower reaches samples, and the western Mu Us desert and the Chinese Loess Plateau samples, show two prominent peaks at \sim 450 and \sim 250 Myr ago, matching NE Tibetan source rock signatures^{15,24}. In contrast, only one prominent peak at ~ 250 Myr ago is expressed in the middle reach, Cretaceous sandstones and the eastern Mu Us desert. In addition, the ages falling between 2,750 and 1,500 Myr ago account for <30% of ages for the upper and lower reaches, the western Mu Us desert and the Chinese Loess Plateau, but comprise >60% of ages from the middle reach, Cretaceous sandstones and eastern Mu Us desert. The heavy mineral assemblages of the upper and lower reaches, western Mu Us desert and Chinese Loess Plateau are dominated by unstable mineral amphibole followed by epidote, while by contrast the middle reach, Cretaceous sandstones and eastern Mu Us desert samples are dominated by stable mineral garnet, with amphibole

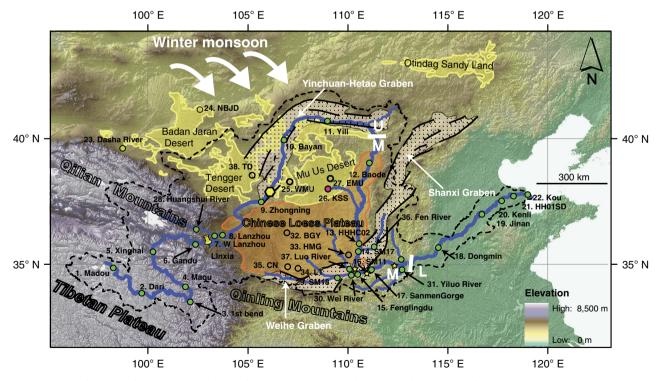


Figure 1 | Map showing the Yellow River and the sampling sites. The upper (U), middle (M) and lower (L) reaches of the Yellow River are divided by white lines. The U reach is further subdivided into the plateau/canyon portion and the alluvial platform portion by the Qingtong Gorge (the yellow hexagon with black boundary). Numbers represent locations of provenance samples. Numbers 1–22 represent the main stream sites of the Yellow River. Samples 14 and 14' are very close, so 14' is not shown. Location of the Jishi conglomerates is shown with a yellow pin labelled as Linxia. The Wuquan conglomerates and Lanzhou terrace sites in Fig. 2 are near site 8. The M reach paleo-river sites in Fig. 2 are shown with yellow stars. The Yellow River's drainage area is highlighted by thick black dashed contour. The graben sediment filling system⁸ is bounded by black line with ticks filled with dots. Sample description is in Supplementary Table 1.

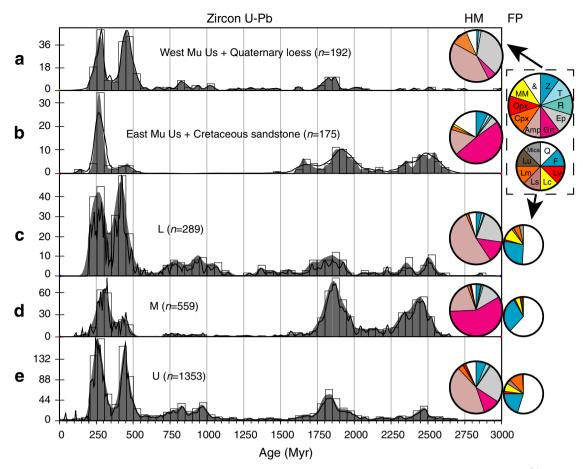


Figure 2 | Provenance data from the Yellow River and potential source regions. (a) West Mu Us desert and Quaternary loess²⁴. **(b)** East Mu Us desert and Cretaceous North China Craton sandstone²⁴. **(c-e)** Lower (L), middle (M) and upper (U) reach modern Yellow River, respectively. For the zirocn U-Pb age plots, black lines and grey shade are normalized probability density plot (PDP) and kernel density estimation (KDE) plots⁶⁷, respectively, and the open rectangles are age histograms. The big and small wheels inside the dashed rectangle in the upper right corner show the legend of the heavy mineral (HM) and framework petrography (FP) plots, respectively. For HM plots, Z: zircon; T: tourmaline; R: rutile; Ep: epitode; Grt: garnet; Amp: amphibole; Cpx: clinopyroxene; Opx: Orthopyroxene; MM: metasedimentary minerals (chloritoid + staurolite + andalusite + kyanite + sillimanite); &: others. For FP plots: Q: quartz; F: feldspar; L: lithic fragments (Lv: volcanic; Lc: carbonate; Ls: shale/siltstone + chert; Lm: metamorphic; Lu: ultramafic). Provenance data of the individual samples within U (samples 1–11), M (samples 13–17) and L (samples 18–22) are combined for ease of visualization because they have a similar signal within each interval. Individual plots are shown in Supplementary Figs 1 and 2. Zircon U-Pb data are in Supplementary Data sets 1, 2 and 3. Heavy mineral and bulk petrography data are in Supplementary Tables 2 and 3, respectively.

as the second most abundant mineral type (Fig. 2). In terms of the bulk petrography data, the middle reach has higher quartz content but less lithic fragments than the upper and lower reaches (Fig. 2), indicating higher sediment maturity for the middle reach sediment. This is consistent with their greater garnet content as well as the similarity between heavy mineral and zircon U–Pb signatures of middle reach sediment and the highly weathered Cretaceous sandstones overlying the North China Craton.

Paleo Yellow River provenance data. Comparison of zircon U–Pb data from paleo-river terrace sediment in the upper reach (near site 8: Lanzhou) with the middle reach (near sites 15 and 16) demonstrates that the situation of the upper and the middle reaches having different provenance persists from at least ~ 1.7 Myr ago (Fig. 3; Supplementary Fig. 4). The occurrence of ~ 3.6 Myr ago terrace conglomerates in Linxia (Jishi conglomerates; yellow pin in Fig. 1) and Lanzhou (Wuquan conglomerates; site 8) that also show similar zircon U–Pb provenance signatures to the current and Pleistocene upper reach provenance signal (Fig. 3; Supplementary Fig. 4) confirm that the

current location and pattern of Yellow River upper reach drainage was broadly formed at least by then.

Discussion

To understand the significance of these data, we interpret them in the context of the Yellow River drainage. The Yellow River has traditionally been divided into the upper, the middle and the lower reaches, based on geographical position, elevation and erosional/depositional patterns^{26–28}. The upper reach and the middle reach each consist of an erosional section and a depositional section (Supplementary Fig. 5), while the lower reach is characterized by sediment deposition alone^{26–28}. The upper reach of the Yellow River is subdivided into an erosional plateau/canyon portion and a depositional alluvial plain portion^{27,28}, separated by the Qingtong Gorge (the yellow hexagon in Fig. 1). Due to the high topographic gradient (Supplementary Fig. 5), the Yellow River flows rapidly and incises in the plateau/canyon portion on the NE Tibetan Plateau, with limited sediment deposition^{27,28}. When the river passes the Qingtong Gorge, leaves the NE Tibetan Platau and enters the

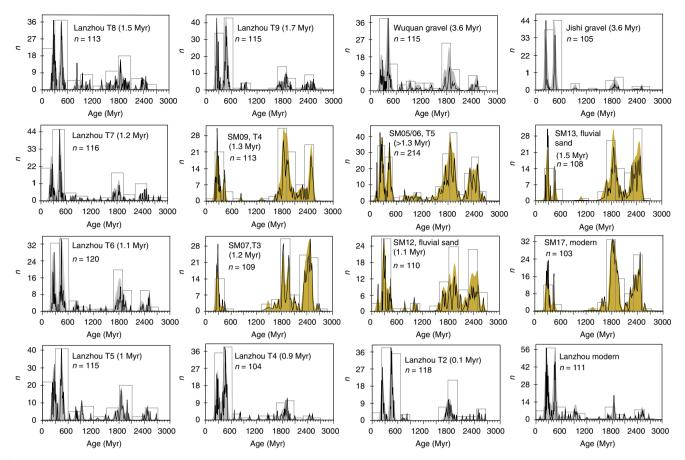


Figure 3 | Zircon U-Pb ages of the paleo-upper and -middle reach Yellow River. Upper and middle reach data are in grey and yellow, respectively. Black lines and colour shades are normalized probability density plot (PDP) and kernel density estimation (KDE) plots⁶⁷, respectively, and the open rectangles are age histograms. For quantitative comparison of similarities between these data, please refer to Supplementary Fig. 3. Tx: the terrace number.

Yinchuan-Hetao Graben system, its velocity decreases resulting in deposition and formation of the Yinchuan-Hetao alluvial platform^{8,27} (Fig. 1; Supplementary Fig. 5). Both Quaternary Chinese Loess Plateau sediment and modern western Mu Us sands show similar provenance signatures to this upper reach sediment (Fig. 2) and are located directly downwind of the Yinchuan-Hetao Graben system under East Asian winter monsoon dust transportation circulation (Fig. 1). Thus, we propose that these extensive river sediment deposits serve as a major source for the western Mu Us desert and the Loess Plateau. By contrast, the middle reach of the Yellow River is dominantly characterized by erosion^{8,27}, as the river enters the Jinshan Canyon (from the upper/middle reach boundary to site 15; Supplementary Fig. 5). A small depositional zone²⁷ occurs at the very end of the middle reach between Xiaolangdi (the yellow star near site 31 in Fig. 1) and Taohuayu (the boundary between the middle and the lower reaches in Fig. 1). The erosional portion of the middle reach has formed deeply incised canyons into Cretaceous sandstone bedrock and underlying North China Craton^{8,25,29}, which, as shown in the provenance data (Fig. 2), is the dominant river sediment source in the middle reach, rather than the overlying loess³⁰. We propose a conceptual model for Yellow River sediment dynamics and Chinese Loess Plateau formation in which both the western Mu Us desert and the Loess Plateau materials are sourced from Yellow River alluvium that is eroded and transported from the NE Tibetan Plateau, deposited in Yinchuan-Hetao alluvial platform, and is then locally redistributed by winter monsoon winds (Fig. 4).

While some past research emphasizes aeolian transport from the Chinese northern deserts in formation of the Chinese Loess Plateau³¹⁻³⁶, the evidence for this is also compatible with our conceptual model (Figs 1 and 4). Loess grain size has a southward decreasing trend³⁴, which is consistent both with a northern Chinese deserts or Yellow River source for the loess. However, our data show that sands of the western Mu Us are also derived from the Yellow River. Furthermore, recent desert drilling^{37,38} has demonstrated a late Pleistocene formation age (~ 1 Myr ago) for the Tengger and the Badan Jaran desert (Fig. 1). This is significantly younger than the formation age of the Chinese loess and suggests that direct dust transport from these two deserts is only a minor factor in Chinese Loess Plateau formation. In contrast, loess³⁹ immediately south of the Mu Us desert (Jingbian; south of site 26 at the current boundary of the Loess Plateau) has a basal age of 3.5 Myr ago, synchronous with increased sedimentation rate across the central Loess Plateau generally^{40,41} (Fig. 5) and with the earliest terrace deposits from the river. Furthermore, available satellite imagery⁴² from a storm event (14-17 April 1998) clearly shows that modern dust storms travelling over the Loess Plateau originate in areas north to northwest of this region, including the Yinchuan-Hetao floodplain. The Yinchuan-Hetao floodplain is, along with the Mu Us, the last major possible sediment source for these storms before they reach the Loess Plateau, providing modern observations consistent with our conceptual model.

The coarse grain size of the Mu Us desert sands makes the possibility of direct aeolian transport from NE Tibetan source regions unlikely, therefore, requiring fluvial transport followed by

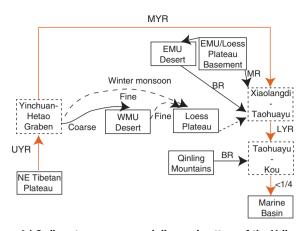


Figure 4 | Sediment provenance and dispersal pattern of the Yellow **River.** The three depositional areas along the Yellow River are shown by dashed rectangles. UYR, upper Yellow River; MYR, middle Yellow River; LYR, lower Yellow River; MR, main river; BR, branch river; EMU, East Mu Us; WMU, West Mu Us. Xiaolangdi is indicated by the yellow star near site 31 in Fig. 1. Taohuayu corresponds to the boundary between the middle and the lower reaches of the Yellow River in Fig. 1. Kou corresponds to site 22 in Fig. 1. River transport and winter monsoon transport are represented by straight and curved lines, respectively. Fine (dashed curved line) and coarse (solid curved line) particles are transported to the Loess Plateau and the western Mu Us desert, respectively, by the East Asian winter monsoon. Less than 1/4 of the lower reach sediment is transported to the marine basin^{1,30}. The dashed straight line with arrow indicates the relative unimportance of the Loess Plateau in contributing sediment to the middle reach of the Yellow River. The provenance shift in the lower portion of the Yellow River suggests that a new sediment source is introduced and we attribute this source to erosion of the Qinling Mountains by branch rivers.

only more localized aeolian transport. Furthermore, the abrupt shift in provenance away from loess signatures in the middle reach (Fig. 2) occurs precisely when eroding loess on the Loess Plateau would be expected to overwhelm the sediment budget of the river (Figs 1 and 2). We discount dilution as an explanation for this shift in provenance signals (Fig. 2) away from loess in the middle reach as this would require orders of magnitude increases in sediment load to explain the change from the double peak dominance (~450 and ~250 Myr ago) in the loess and upper reach zircon U-Pb data, to the ~ 250 Myr ago single peak dominance at Baode (sample 12) (Fig. 2; Supplementary Figs 1 and 6). Sediment load only increases $\sim 24\%$ from the end of the upper reach to Baode²¹. Thus, we argue that the Loess Plateau and adjacent western Mu Us desert, where provenance signatures match the upper reaches' and demonstrate a NE Tibet origin²⁴ (Fig. 2), are acting as sinks for NE Tibetan Plateau-derived sediment carried in the upper reach of the Yellow River.

As an approximate check on the feasibility of our model, we calculate the first-order length of time required for Yellow River sediment to fill the Quaternary portion of the approximate volume of the Loess Plateau, using the modern sediment load measured at the Xunhua observation station ($\sim 20 \,\mathrm{km}$ east of site 6). The amount of time ($\sim 1.65 \,\mathrm{Myr}$ ago) is of the same order as the basal age of the Quaternary, suggesting Yellow River sediment flux is sufficient to explain the Loess Plateau volume, consistent with our model (Methods). There are considerable uncertainties on this estimate, especially over land use changes and changes in river sediment load through time, as well as possible erosion or deflation on the Loess Plateau. Prior research⁴³ suggests that moderate land use by humans may increase sediment yield by a factor of 2–3. As such, even if we suggest a 2–5 factor decrease in sediment load of the Yellow River when there was no significant

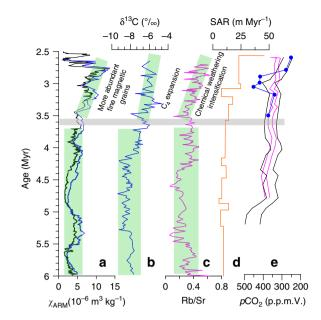


Figure 5 | Paleoclimatic records during 6-2.5 Myr. (a-c) Loess magnetic⁵⁵, carbon isotope⁵⁴ and Rb/Sr ratio³³ records of the East Asian summer monsoon variations. (**d**) Sedimentation accumulation rate (SAR) from the central Chinese Loess Plateau⁴⁰. (**e**) Recent atmospheric pCO_2 records^{68,69}. χ_{ARM} , anhysteretic remanent magnetization susceptibility. Maximum and minimum ranges of alkenone-based CO₂ data are shown with black (Ocean Drilling Project Site 999, Caribbean Sea) and pink (Ocean Drilling Project Site 925, western Atlantic Ocean) lines; the boron-based CO₂ data trend is shown by the blue line with dots (Ocean Drilling Project Site 999). We note that ref. 69 presented six alkenone-based CO₂ records for the Plio-Pleistocene period and that they all show a decreasing trend. However, site 925 has the highest precision and does not show anomalously high CO₂ after 2.7 Myr ago, as in site 806. As such, site 925 data were selected for inclusion here.

human activity, the calculated time required to fill in the Quaternary portion of the Loess Plateau (3.3–8.3 Myr ago) is still on the same order as the bottom age of the Quaternary. However, given these unavoidable uncertainties, we stress that we only use this calculation to determine whether our hypothesis is generally plausible (that is, that the required time is of the order of millions of years rather than 10–100 s of millions of years). Thus, it seems feasible that the large increases in loess sediment accumulation rate and area observed during the Pliocene and Pleistocene⁴⁰ (Fig. 5d) at least partially result from increased river incision and downstream transport of material from NE Tibet via the Yellow River, rather than due solely to intensified aridity as previously suggested⁴⁴.

It is interesting to note that the provenance of the lower reach Yellow River is similar to that of the upper reach after the confluence with the Yiluo River (Fig. 1). The provenance shift appears to indicate the effects of the Yiluo River (Fig. 1), which brings in sediment derived from the Qinling Mountains characterized by abundant Phanerozoic zircon U–Pb ages with a double peak^{45–47} at 450 and 250 Myr ago, resulting in a similar signal between the lower and upper reaches, despite different source admixtures (Figs 1 and 4). Again, this provenance shift is consistent with modern observation that the middle reach eroded sediment is deposited between Xiaolangdi and Taohuayu^{27,28}, providing further evidence for terrestrial storage of denudation materials for large rivers. For the modern Yellow River, it is well recorded that only 24% of the sediments flowing past the Sanmen Gorge enter the ocean and the rest are deposited on alluvial plain and the delta regions^{1,30}, consistent with our model.

These findings that the NE Tibet-derived sediments of the upper reach are stored on the Loess Plateau and the western Mu Us desert after 3.6 Myr ago requires a fundamental change in our understanding of the origins of Chinese loess dust and the impact of the Yellow River on the Chinese Loess Plateau. Furthermore, it means that orogenic hinterland erosional signals can be masked in marine sedimentary records by sediment storage in terrestrial basins. If the Tibetan Plateau experienced a phase of northeastward growth and accelerated denudation during the late Pliocene, as suggested by climate and tectonic research^{11,33,48,49}. a significant proportion of the denuded sediment would have been stored on land instead of in the adjacent marine basin. Indeed, this accelerated denudation is reflected in increases in loess sediment accumulation rate observed during the Pliocene and Pleistocene⁴⁰ (Fig. 5d). Our findings mean that it is unlikely that marine records will properly detect this event. Unfortunately, there are no Plio-Pleistocene provenance data from the Bohai Sea, where the Yellow River drains, to test this and there are a range of possible responses of the marine sediment record to the terrestrial storage demonstrated here. Heavy mineral data from modern Bohai Sea surface sediment⁵⁰ show that Yellow River marine input is characterized by an assemblage similar to our lower reaches data (for example, dominated by amphibole), consistent with our model. However, there is a clear need for systematic provenance analysis of Plio-Pleistocene Bohai Sea sediment to determine the marine response to NE Tibetan denudation in light of the terrestrial sediment storage that our data demonstrate.

The Yellow River may not be unique in storing most of its upstream-eroded materials on land. Sediment budget research widely demonstrates that although large rivers drain orogenic belts, the majority of the eroded sediments are stored in terrestrial basins and trailing edge margins^{51–53}. Instead, small mountain rivers, which are often close to steep active continental margins, play a key role in transporting materials to the ocean⁵². Thus, our model can help explain the recent evidence for mismatches between the terrestrial sedimentation rate record and the marine Beryllium isotope proxy record of denudation, as well as between late Cenozoic global CO₂ and marine sediment volume records³.

The increased NE Tibetan denudation and apparent onset of enhanced Yellow River drainage at \sim 3.6 Myr ago are coincident with an increase in C₄ plant proportion⁵⁴, degree of chemical weathering³³ and pedogenic magnetic mineral concentration⁵⁵ (Fig. 5), suggesting that an enhanced monsoon climatic threshold was also reached at the same time. However, our data do not allow us to determine whether this monsoon increase and concurrent increased climate fluctuation amplitude9 or rather tectonic uplift^{33,48} caused this increased denudation in NE Tibet. While these enhanced summer monsoon conditions could have promoted increased drainage and erosion, coincident with increased loess accumulation rate on land, the relationship between climate change, Tibetan uplift, and denudation has always been difficult to determine⁵⁶⁻⁵⁸. Despite this, one potential inference from this result is that the increased NE Tibetan Plateau Pliocene denudation recorded in the loess deposits may be an important driver for Pliocene climate cooling. Increased denudation is known to increase terrestrial chemical weathering and organic carbon burial 10,59 and may have also increased the flux of dust to the Pacific ocean, stimulating marine phytoplankton production^{60,61}. All of these factors promote Pliocene atmospheric CO₂ drawdown (Fig. 5e) and climatic cooling.

In summary, our research provides the first comprehensive provenance data set demonstrating that the majority of NE Tibet denuded material was deposited on the Loess Plateau and the western Mu Us desert, instead of being effectively delivered to the lower reach and the marine basins since at least the middle Pleistocene. This not only casts new light on the origins of Chinese loess but it undermines the principle of using marine sediment to infer terrestrial denudation and to understand the complex relationship between denudation and climate change. Furthermore, our data suggest that increased NE Tibet denudation recorded in Yellow River-derived sediment on the Loess Plateau is a potentially important driver in Pliocene climate cooling.

Methods

Framework petrography. Samples were collected from active fluvial bars of the Yellow River (Huang He) and some of its major tributaries. They were impregnated with Araldite, cut into standard thin sections, stained with alizarine red to distinguish dolomite and calcite and analysed by counting 400 points under the microscope (Gazzi-Dickinson method⁶²). Sands were classified according to their main components (Q = quartz; F = feldspars; L = lithic fragments), considered only where exceeding 10% QFL and listed in order of abundance (for example, in a litho-feldspatho-quartzose sand Q>F>L>10% QFL). Full quantitative information was collected on coarse-grained rock fragments, and metamorphic types were classified according to protolith composition and metamorphic rank. Very-low- to low-rank metamorphic lithics, for which protoliths can still be inferred, are subdivided into metasedimentary (Lms) and metavolcanic (Lmv) categories. Medium- to high-rank metamorphic lithics are subdivided into felsic (metapelite, metapsammite and metafelsite; Lmf) and mafic (metabasite; Lmb) categories. Median grain size was determined in thin section by ranking and visual comparison with sieved standards.

Heavy minerals. Heavy minerals were separated by centrifuging in sodium polytungstate (density $\sim 2.90 \text{ g cm}^{-3}$), and recovered by partial freezing with liquid nitrogen. The obtained fraction was weighted and mounted for counting on glass slides with Canada balsam. On grain mounts, between 200 and 250 transparent heavy mineral grains were point-counted at suitable regular spacing under a petrographic microscope to obtain real volume percentages⁶³.

Zircon U-Pb dating. Detrital zircon grains were separated by standard heavy liquid techniques, selected randomly and analysed by laser ablation inductively coupled plasma mass spectrometry in the Department of Geological Sciences at the University of Texas at Austin (seven Lanzhou terrace samples, one Wuquan conglomerate sample and three upper reach modern river samples: 8, 10 and 11), University of Arizona (Linxia gravel sample) and University College London (the rest of the modern Yellow River samples), following the standard procedure of each laboratory^{16,64,24}. We apply a 15–10% discordance filter to the generated data. For ages younger than 1,000 Myr ago, the discordance is defined as (²⁰⁷Pb/²³⁵U-²⁰⁶Pb/²³⁸U)/²⁰⁷Pb/²³⁵U⁺¹⁰⁰; for ages older than 1,000 Myr ago, the discordance is defined as (²⁰⁷Pb/²³⁶U)/²⁰⁷Pb/²⁰⁶Pb-²⁰⁶Pb/²³⁸U)/²⁰⁷Pb/²⁰⁶Pb²³⁸U) ages were adopted for the ages younger than 1,000 Myr ago, although we slightly shift the cutoff age so as to not break cluster ages for different samples.

Mass balance calculation. We calculate the approximate, first-order amount of time required for Yellow River sediment to fill the Quaternary portion of the Loess Plateau using the modern sediment load data in Xunhua station (~20 km east of site 6). The approximate timing (1.65 Myr ago) is of the same order as the basal age of the Quaternary, fully consistent with our model. The Loess Plateau area³¹ (A) is set to 4.4×10^{11} m². Loess thickness (T) is set to 100 m (ranging from 200 to 0 m from west to east, respectively, during the Quaternary). Dry density⁶⁵ of loess (D) is set to 1,500 kg m⁻³. Annual sand transport amount (AA) in the Xunhua station⁶⁶ (year 1946–1985; before the dam construction) is 4×10^7 ton per year.

$$Timing = A \times T \times D \times AA^{-1} = 1.65 \,\text{Myr} \tag{1}$$

References

- Milliman, J. D. & Meade, R. H. World-wide delivery of river sediment to the oceans. J. Geol. 91, 1-21 (1983).
- Rea, D. K. in Synthesis of Results from Scientific Drilling in the Indian Ocean Vol. 70 (eds Duncan, R. A. et al.) 387–402 (American Geophysical Union, 1992).
- Willenbring, J. K. & von Blanckenburg, F. Long-term stability of global erosion rates and weathering during late-Cenozoic cooling. *Nature* 465, 211–214 (2010).
- Clift, P. D. et al. Correlation of Himalayan exhumation rates and Asian monsoon intensity. Nat. Geosci. 1, 875–880 (2008).
- Kong, P., Jia, J. & Zheng, Y. Time constraints for the Yellow River traversing the Sanmen Gorge. *Geochem. Geophys. Geosyst.* 15, 395–407 (2014).

- 6. Craddock, W. H. *et al.* Rapid fluvial incision along the Yellow River during headward basin integration. *Nat. Geosci.* **3**, 209–213 (2010).
- Pan, B. *et al.* The approximate age of the planation surface and the incision of the Yellow River. *Palaeogeogr. Palaeoclimatol. Palaeoecol.* 356-357, 54–61 (2012).
- Lin, A., Yang, Z., Sun, Z. & Yang, T. How and when did the Yellow River develop its square bend? *Geology* 29, 951–954 (2001).
- Zhang, P., Molnar, P. & Downs, W. R. Increased sedimentation rates and grain sizes 2-4Myr ago due to the influence of climate change on erosion rates. *Nature* 410, 891–897 (2001).
- 10. Métivier, F., Gaudemer, Y., Tapponnier, P. & Klein, M. Mass accumulation rates in Asia during the Cenozoic. *Geophys. J. Int.* **137**, 280-318 (1999).
- 11. Pan, B., Hu, Z., Wang, J., Vandenberghe, J. & Hu, X. A magnetostratigraphic record of landscape development in the eastern Ordos Plateau, China: transition from Late Miocene and Early Pliocene stacked sedimentation to Late Pliocene and Quaternary uplift and incision by the Yellow River. *Geomorphology* 125, 225–238 (2011).
- 12. Sun, Y. B. et al. Tracing the provenance of fine-grained dust deposited on the central Chinese Loess Plateau. Geophys. Res. Lett. 35, L01804 (2008).
- Chen, J. & Li, G. Geochemical studies on the source region of Asian dust. Sci. China 54, 1279–1301 (2011).
- Zhang, X. Y., Arimoto, R. & An, Z. S. Dust emission from Chinese desert sources linked to variations in atmospheric circulation. J. Geophys. Res. 102, 28041–28047 (1997).
- Pullen, A. *et al.* Qaidam Basin and northern Tibetan Plateau as dust sources for the Chinese Loess Plateau and paleoclimatic implications. *Geology* 39, 1031–1034 (2011).
- Nie, J. et al. Provenance of the upper Miocene-Pliocene Red Clay deposits of the Chinese loess plateau. Earth Planet. Sci. Lett. 407, 35–47 (2014).
- 17. Xiao, G. *et al.* Spatial and glacial-interglacial variations in provenance of the Chinese Loess Plateau. *Geophys. Res. Lett.* **39**, L20715 (2012).
- Che, X. & Li, G. Binary sources of loess on the Chinese Loess Plateau revealed by U-Pb ages of zircon. *Quat. Res.* 80, 545–551 (2013).
- Sun, J. M. & Zhu, X. K. Temporal variations in Pb isotopes and trace element concentrations within Chinese eolian deposits during the past 8Ma: Implications for provenance change. *Earth Planet. Sci. Lett.* **290**, 438–447 (2010).
- 20. An, Z., Kukla, G., Porter, S. C. & Xiao, J. Late quaternary dust flow on the chinese Loess Plateau. *Catena* 18, 125–132 (1991).
- 21. Han, P. & Ni, J. Sources of coarse sediment in middle reach of the Yellow River. *J. Sedement. Res.* **3**, 48–56 (1997).
- 22. Wang, S. M. *et al.* Sedimentary records of environmental evolution in the Sanmen Lake Basin and the Yellow River running through the Sanmenxia Gorge eastward into the sea. *Sci. China* (*D*) **45**, 595–608 (2002).
- Milliman, J. D., Yun-Shan, Q., Mei-e, R. & Saito, Y. Man's influence on the erosion and transport of sediment by Asian rivers: the Yellow River (Huanghe) example. J. Geol. 95, 751–762 (1987).
- Stevens, T. et al. Genetic linkage between the Yellow River, the Mu Us desert, and the Chinese Loess Plateau. Quat. Sci. Rev. 78, 355–368 (2013).
- Li, X., Dong, G., Jin, H., Su, Z. & Wang, Y. Discovery of Ordos Cretaceous dune rock and its significance. *Chin. Sci. Bull.* 44, 2102–2106 (1999).
- Yellow River Conservancy Commission. Hydrometric Data in the Yellow River Basin Vol. 1–2 (Yellow River Conservancy Commission, 1985).
- Sun, J., Chai, Y., Wang, G., Zhang, G. & Li, J. Review on effects of sediment on the water quality of the Yellow River. J. Sedement. Res. 1, 72–80 (2010).
- Ran, L. *et al.* River channel change at Toudaoguai section and its response to water and sediment supply of the Upper Yellow River. *Acta Geogr. Sin.* 5, 531–540 (2009).
- Eryong, Z. et al. Regional geology and hydrogeology of the Yellow River basin. Bull. Geol. Surv. Jpn 60, 19–32 (2009).
- Long, Y. & Xiong, G. Sediment measurement in the Yellow River. Int. Assoc. Hydrol. Sci. Pub. 133, 275–285 (1981).
- 31. Liu, T. S. Loess and the Environment (China Ocean Press, 1985).
- Guo, Z. T. et al. Onset of Asian desertification by 22Myr ago inferred from loess deposits in China. Nature 416, 159–163 (2002).
- 33. An, Z. S., Kutzbach, J. E., Prell, W. L. & Porter, S. C. Evolution of Asian monsoons and phased uplift of the Himalaya-Tibetan plateau since Late Miocene times. *Nature* **411**, 62–66 (2001).
- 34. Ding, Z. L., Derbyshire, E., Yang, S. L., Sun, J. M. & Liu, T. S. Stepwise expansion of desert environment across northern China in the past 3.5Ma and implications for monsoon evolution. *Earth Planet. Sci. Lett.* 237, 45–55 (2005).
- Lu, H. Y., Vandenberghe, J. & An, Z. S. Aeolian origin and palaeoclimatic implications of the 'Red Clay' (north China) as evidenced by grain-size distribution. J. Quat. Sci. 16, 89–97 (2001).
- 36. Sun, J. Provenance of loess material and formation of loess deposits on the Chinese Loess Plateau. *Earth Planet. Sci. Lett.* **203**, 845–859 (2002).
- Li, Z. et al. Chronology studies of a drill core in the central Tengger Desert of China and its implication for Asian desertification. Quat. Sci. Rev. 85, 85–98 (2013).

- Wang, F. et al. Formation and evolution of the Badain Jaran Desert, North China, as revealed by a drill core from the desert centre and by geological survey. Palaeogeogr. Palaeoclimatol. Palaeoecol. 426, 139–158 (2015).
- Ding, Z., Sun, J. & Liu, D. Stepwise advance of the Mu Us desert since late Pliocene: Evidence from a red clay-loess record. *Chin. Sci. Bull.* 44, 1211–1214 (1999).
- Sun, D. *et al.* Magnetostratigraphy and palaeoenvironmental records for a Late Cenozoic sedimentary sequence from Lanzhou, Northeastern margin of the Tibetan Plateau. *Glob. Planet. Change* 76, 106–116 (2011).
- An, Z. H. *et al.* Multiple expansions of C-4 plant biomass in East Asia since 7 Ma coupled with strengthened monsoon circulation. *Geology* 33, 705–708 (2005).
- 42. Perkins, S. Dust, the thermostat: How tiny airborne particles manipulate global climate. *Sci. News* **160**, 200–202 (2001).
- Saunders, I. & Young, A. Rates of surface processes on slopes, slope retreat and denudation. *Earth Surf. Proc. Landf.* 8, 473–501 (1983).
- Rea, D. K., Snoeckx, H. & Joseph, L. H. Late Cenozoic eolian deposition in the North Pacific: Asian drying, Tibetan uplift, and cooling of the northern hemisphere. *Paleoceanography* 13, 215–224 (1998).
- 45. Lease, R. O., Burbank, D. W., Gehrels, G. E., Wang, Z. C. & Yuan, D. Y. Signatures of mountain building: Detrital zircon U/Pb ages from northeastern Tibet. *Geology* 35, 239–242 (2007).
- 46. Liang, M., Wang, Z., Zhou, S., Zong, K. & Hu, Z. The provenance of Gansu Group in Longxi region and implications for tectonics and paleoclimate. *Sci. Chin.* (D) 57, 1221–1228 (2014).
- Liu, S. *et al.* Late Tertiary reorganizations of deformation in Northeastern Tibet constrained by stratigraphy and provenance data from Eastern Longzhong Basin. J. Geophys. Res. doi:10.1002/2015JB011949 (2015).
- 48. Fang, X., Garzione, C., Van der Voo, R., Li, J. & Fan, M. Flexural subsidence by 29Ma on the NE edge of Tibet from the magnetostratigraphy of Linxia Basin, China. *Earth Planet. Sci. Lett.* **210**, 545–560 (2003).
- Metivier, E., Gaudemer, Y., Tapponnier, P. & Meyer, B. Northeastward growth of the Tibet plateau deduced from balanced reconstruction of two depositional areas: the Qaidam and Hexi Corridor basins, China. *Tectonics* 17, 823–842 (1998).
- Han, Z., Yi, W., Li, M., Zhang, J. & Zou, H. Analysis for heavy mineral characteristics and material provenance in the sediments of the Northern Bohai Bay. *Period Ocean Univ. Chin.* 43, 73–79 (2013).
- 51. Dickinson, W. R. in New perspectives in basin analysis 3-25 (Springer, 1988).
- Milliman, J. D. & Syvitski, J. P. Geomorphic/tectonic control of sediment discharge to the ocean: the importance of small mountainous rivers. *J. Geol.* 100, 525–544 (1992).
- 53. Potter, P. E. Significance and origin of big rivers. J. Geol. 13-33 (1978).
- Ding, Z. L. & Yang, S. L. C3/C4 vegetation evolution over the last 7.0Myr in the Chinese Loess Plateau: evidence from pedogenic carbonate delta C13. *Palaeogeogr. Palaeoclimatol. Palaeoecol.* 160, 291–299 (2000).
- 55. Nie, J. et al. Pacific freshening drives Pliocene cooling and Asian monsoon intensification. Sci. Rep. 4, 5474 (2014).
- Molnar, P. & England, P. Late Cenozoic uplift of mountain ranges and global climate change: chicken or egg? *Nature* 346, 29–34 (1990).
- Dupont-Nivet, G., Hoorn, C. & Konert, M. Tibetan uplift prior to the Eocene-Oligocene climate transition: Evidence from pollen analysis of the Xining Basin. *Geology* 36, 987–990 (2008).
- Garzione, C. N. Surface uplift of Tibet and Cenozoic global cooling. *Geology* 36, 1003–1004 (2008).
- Galy, V. *et al.* Efficient organic carbon burial in the Bengal fan sustained by the Himalayan erosional system. *Nature* 450, 407–410 (2007).
- Martin, J. H. et al. Testing the iron hypothesis in ecosystems of the equatorial Pacific-ocean. Nature 371, 123–129 (1994).
- Jickells, T. D. *et al.* Global iron connections between desert dust, ocean biogeochemistry, and climate. *Science* 308, 67–71 (2005).
- Ingersoll, R. V. *et al.* The effect of grain-size on detrital modes a Test of the Gazzi-Dickinson Point-Counting method. *J. Sediment. Petrol.* 54, 103–116 (1984).
- Galehouse, J. S. in *Procedures in Sedimentary Petrology*. (ed. Carver, R.E.) 385–407 (Wiley, 1971).
- Gehrels, G. in *Tectonics of Sedimentary Basins: Recent Advances.* (eds Busby, C. & Azor, A.) 45–62 (Wiley-Blackwell Publishing, 2012).
- Shao, S., Wang, L., Tao, H., Wang, Q. & Wang, S. Structural index of loess and its relation with granularity, density and humidity. *Chines J. Geot. Eng.* 36, 1387–1393 (2014).
- 66. Li, W. & Wu, G. Source and Composition of Water and Sediment in Upper Reaches of the Yellow River in Qinghai Province. *Bull. Soil Water Conserv.* 19, 6–10 (1999).
- Vermeesch, P. On the visualisation of detrital age distributions. *Chem. Geol.* 312, 190–194 (2012).
- Seki, O. *et al.* Alkenone and boron-based Pliocene pCO 2 records. *Earth Planet. Sci. Lett.* 292, 201–211 (2010).

ARTICLE

69. Pagani, M., Liu, Z. H., LaRiviere, J. & Ravelo, A. C. High Earth-system climate sensitivity determined from Pliocene carbon dioxide concentrations. Nat. Geosci. 3, 27-30 (2010).

Acknowledgements

We are grateful for informal comments by Carmala Garzione. This work is co-supported by the (973) National Basic Research Program of China (Grant Nos 2010CB403301 and 2013CB956400), the Strategic Priority Research Program of the Chinese Academy of Sciences (Grant No. XDB03020400), the National Natural Science Foundation (Grant Nos. 41422204; 41172329; 41021091; 41321061), a UK Natural Environment Research Council (NERC) standard Grant NE/I008837/1, a 'Fondazione Fratelli Confalonieri' fellowship and a US National Science Foundation Grant (No. 1348005).

Author contributions

J.N., T.S., H.L. and B.P. conceived and designed the experiments; M.R., D.S., E.G., M.L., A.B., S.A., H.L., X.H., S.L., A.R., G.V., W.P., A.C. and S.J. performed the experiments; all authors analysed the data; J.S., P.V. and D.B. contributed materials/analysis tools; J.N. and T.S. co-wrote the paper with the help of the co-authors.

Additional information

Supplementary Information accompanies this paper at http://www.nature.com/ naturecommunications

Competing financial interests: The authors declare no competing financial interests.

Reprints and permission information is available online at http://npg.nature.com/ reprintsandpermissions/

How to cite this article: Nie, J. et al. Loess Plateau storage of Northeastern Tibetan Plateau-derived Yellow River sediment. Nat. Commun. 6:8511 doi: 10.1038/ncomms9511 (2015).



This work is licensed under a Creative Commons Attribution 4.0 (\mathbf{i}) International License. The images or other third party material in this article are included in the article's Creative Commons license, unless indicated otherwise in the credit line; if the material is not included under the Creative Commons license, users will need to obtain permission from the license holder to reproduce the material. To view a copy of this license, visit http://creativecommons.org/licenses/by/4.0/